Survey in al-Khawd, Khur al-Daba', Muscat Municipality (Sultanate of Oman)

Survey 23.10.2018 interim internal report to Ministry of Heritage and Culture, 25.10.2018 Michela Gaudiello and Paul A. Yule, Heidelberg University

The Ministry of Heritage and Culture requested that we conduct a preliminary survey of the archaeological remains at al-Khawd/Khur al-Dabaʿ c. 250 m S of LuLu al-Bandar (Fig. 6). Atop the two parallel limestone outcroppings tombs and other structures are visible of unknown antiquity. A mapping of the positions of the structures and their study is intended to reveal their importance. The place-name is curious and has the meaning the 'beautiful (wife) of the hyena'.

The vast majority of the 76 anthropogenic structures are hut tombs (Figs. 1 & 5), characteristic of the Early Iron Age (EIA). These are standing house-like burial structures. In most cases such tombs have a flat entrance at one end and opposite it the wall is rounded. The plan usually resembles a u-shape. Most of the tombs at Khur al-Dabaʿ are of this kind, but some have no clearly visible entrance and are oval in plan. Unusual is the selection here of hill tops as a location for EIA hut tombs. This also holds for Bidbid/al-Sawda. Generally they are located in lowlands.

The site consists of two parallel longish mountains, oriented ESE-WNW, some 15 m in height and each about 350 m in length. At the ESE end they converge. The tombs are perched at the highest places. While at most Sharqiyyah sites EIA hut tombs stand alone, at Khur al-Daba' they often cluster, a sign of relations of the owners. 19 tomb clusters, small (2) and large (4), occurred, in addition to groups (one with 29 tombs) which are not strictly defined as clusters (Fig. 3).

The tombs are built of the local limestone. In a few of the tomb clusters black stones are built into the structure giving a colour contrast (Figs. 2 & 4). Most of these tombs lie toward the SE. The black stone derives from the valley between the two mountains. In three cases the tombs were built mostly of black stone.

The dimensions range greatly in size, also in accordance with the state of preservation. Most range from 3.00 to 3.90 m in length, and one reached even 4.90 m. In terms of width, most range from 2.10 to 2.70 m. What varies the most is the height because of the preservation, and 1.40 to 1.80 m are average.

No skeletons occurred, and it is unclear how many skeletons originally were interred in a given tomb. When small tombs agglutinate alongside larger ones, this may be taken as a sign of the burial of a child near its parent.

Orientation of the tombs: In more than half of the tombs, the entrance faces E, NE, SE and rarely other orientations occur. However, there is no general orientation rule for these tombs. Most show an identifiable walled-up entrance, outside either flat or rounded in plan. Nor do these entrances show a unified orientation. At al-Ṣalaylī the outside entrances were nearly all flat. Inside the plan is somewhat oblong. Certain tombs at other sites contained extant EIA skeletons in contracted position. That means that the gaze of the individual would form an axis perpendicular to that of the tomb. It does not suffice to discuss the orientation of the entrance, which originally may have had no meaning for the then

population. There are four possible options for a discussion of the orientation: 1) the individual lying on its right side with the head toward the entrance, 2) the individual lying on its left side with the head toward the entrance, and 3) the head pointing toward or away from the entrance. The tomb entrances are influenced by those of positions of neighbouring tombs. The practices of how one would position his tomb in relation to previous ones requires further study.

These tombs are in relatively good condition and are near the capital area. They show the Early Iron Age in a concrete way. If they are to be developed as a tourist attraction, this will require the implementation of signs and a fence. The signs explain the importance of the tombs for the origins and identity of the country. The two mountains constitute a historical unit. If there were to be an entrance, then it should be on the side visible from the Lu Lu shopping centre. Likewise, refreshment stand could be opened on this side, but not in the middle between the two mountains. There must be receptacles for trash disposal. Some kind of watch should exist to protect the tombs.

Source:

Kh. al-Rasibī-P. Yule-M. Gaudiello, Survey of central Oman, 1–6 January 2018, Heidelberg University & Ministry of Heritage and Culture, 26.01.2018, 20 pages.

URL: http://archiv.ub.uni-heidelberg.de/propylaeumdok/volltexte/2018/3885

M. Gaudiello-P. Yule, Survey in Wadi Musfah, east of Ğebel al-Ṣalayli, Sharqiyyah north province (Sultanate of Oman), Survey 17.-22.10.2018, interim internal report to Ministry of Heritage and Culture, 23.10.2018

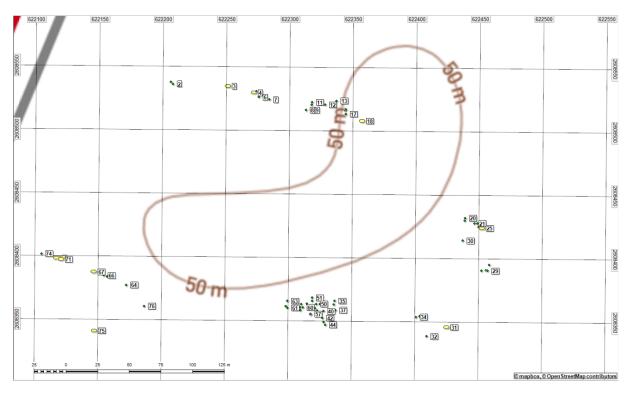


Figure 1. Map of the twin mountains al-Khawd/ Khur al-Daba'. The blue flags indicate EIA tombs. The yellow oblongs show recent shooting emplacements.



Figure 2. Tomb 7. Above left is the N side, above right is the E side, below the plan is ovoid.



Figure 3. Tomb group at al-Khawd/ Khur al-Daba' photographed toward the E.



Figure 4. Tombs at al-Khawd/ Khur al-Daba which built with both white and black stone.




Figure 5. Tombs at al-Khawd/ Khur al-Daba' aerial image prior to the widening of the motorway.

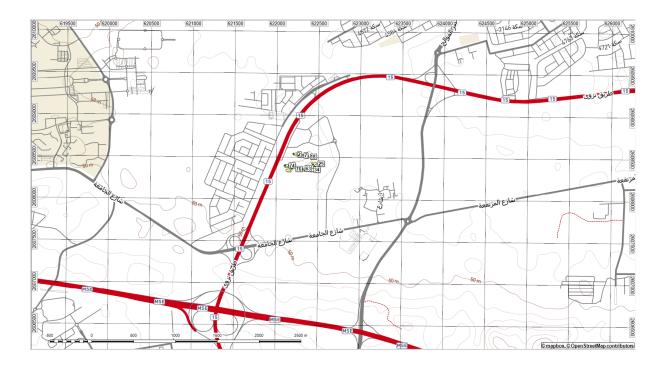


Figure 6. Tombs at al-Khawd/ Khur al-Daba', location of the site.

structure	easting	northing	elevation m	waypoint
1	622.206.385	2.608.537.406	46.053	240
2	622.208.031	2.608.535.870	55 . 577	241
3	622.251.317	2.608.534.460	58.182	242
4	622.271.873	2.608.529.539	59.083	243
5	622.273.904	2.608.530.663	58.595	244
6	622.275.678	2.608.526.027	58.672	245
7	622.284.165	2.608.524.105	58.633	246
8	622.313.117	2.608.516.042	60.595	247
9	622.316.790	2.608.516.073	59.672	248
10	622.317.572	2.608.520.287	60.462	249
11	622.317.759	2.608.522.282	60.014	250
12	622.327.980	2.608.520.485	59.936	251
13	622.337.038	2.608.523.551	60.239	252
14	622.344.237	2.608.517.078	61.183	253
15	622.343.736	2.608.515.966	62.019	254
16	622.344.546	2.608.516.748	62.646	255
17	622.344.575	2.608.513.205	62.803	256
18	622.357.480	2.608.507.887	63.307	257
19	622.438.761	2.608.430.056	60.123	258
20	622.439.256	2.608.431.943	60.800	259
21	622.446.639	2.608.427.797	60.129	260
22	622.448.884	2.608.427.816	60.364	261
23	622.451.149	2.608.425.509	61.350	262
24	622.449.727	2.608.424.722	60.276	263
25	622.452.590	2.608.424.082	58.758	264
26	622.452.360	2.608.390.638	60.270	265
27	622.456.031	2.608.391.001	59.957	266
28	622.458.447	2.608.395.007	59.863	267
29	622.457.261	2.608.390.457	59.615	268
30	622.437.364	2.608.414.099	53.083	269
31	622.425.282	2.608.345.673	64.592	270
32	622.409.421	2.608.338.453	64.672	271
33	622.403.778	2.608.354.130	63.168	272
34	622.401.128 622.336.828	2.608.353.665 2.608.365.861	61.540 61.175	273 274
36	622.336.239	2.608.363.088	60.694	274
37	622.337.604	2.608.358.559	60.749	276
38	622.325.317	2.608.363.328	62.337	277
39	622.327.062	2.608.362.125	62.921	278
40	622.328.018	2.608.357.593	61.372	279
41	622.326.093	2.608.355.915	62.657	280
42	622.327.144	2.608.352.270	62.049	281
43	622.328.191	2.608.349.178	61.408	282
44	622.329.638	2.608.346.976	63.018	283
45	622.323.350	2.608.354.453	62.874	284
46	622.322.225	2.608.354.665	63.202	285

47	622.322.911	2.608.358.104	64.124	286
48	622.321.261	2.608.360.083	64.127	287
49	622.319.173	2.608.365.713	62.996	289
50	622.322.459	2.608.363.304	63.986	290
51	622.318.948	2.608.368.147	63.351	291
52	622.315.832	2.608.362.474	65.025	292
53	622.314.905	2.608.363.463	64.815	293
54	622.310.314	2.608.363.203	63.366	294
55	622.318.138	2.608.355.184	64.148	295
56	622.317.630	2.608.354.959	65.235	296
57	622.318.035	2.608.355.294	64.196	297
58	622.309.846	2.608.358.216	65.438	298
59	622.309.724	2.608.360.540	64.835	299
60	622.311.765	2.608.360.557	64.216	300
61	622.299.726	2.608.360.124	65.345	301
62	622.298.288	2.608.361.219	65.542	302
63	622.299.476	2.608.365.548	64.654	303
64	622.172.515	2.608.377.109	69.333	304
65	622.157.254	2.608.383.515	70.591	305
66	622.154.797	2.608.384.380	72.459	306
67	622.146.506	2.608.387.301	73.469	307
68	622.123.648	2.608.398.958	72.138	308
69	622.119.678	2.608.397.707	72.190	309
70	622.116.919	2.608.398.127	72.079	310
71	622.120.705	2.608.396.940	72.547	311
72	622.109.449	2.608.400.500	72.963	312
73	622.110.267	2.608.400.286	72.269	313
74	622.105.258	2.608.401.241	71.686	314
75	622.147.303	2.608.340.798	59.635	315
76	622.186.739	2.608.360.507	59.364	316

Table 1. The structure numbers at al-Khawd/ Khur al-Daba', their 3D UTM coordinates (zone 40 Q).